

April 9, 2010





Monitoring & Maintenance

Graded Banks

- Inspect new plantings
- Irrigate woody plants during first growing season
- Remove nuisance, invasive species
- Allow recruitment of native species
- Use only permeable materials for access paths

Monitoring & Maintenance Planted Marshes

- Replace washed out plugs
- Survey elevations at failed areas, re-grade and re-plant as needed
- Remove tidal debris & trash at least annually
- Irrigate high marsh during dry spells until established
- Prune overhanging branches
- Remove nuisance, invasive species
- Do <u>not</u> mow
- Avoid using lawn chemicals nearby

Monitoring & Maintenance

Fiber Logs

Hybrid Structures

- Inspect frequently
- Pound loose stakes back into ground ASAP
- Inspect revetments after storms
- Replace scattered stones
- Modify tidal openings if needed
- Raise sill height if bank
 erosion continues

Professional Service Opportunities

Design & Construction

- Alternatives analysis
- Concept drawings
- Permit applications & coordination
- Construction management
 - Sub-contractors for installing fiber logs, planted marshes
- Post-construction surveys
 - To confirm design standards, permit compliance

Professional Service Opportunities

Long-Term

- Routine inspections and maintenance
- Planted area enhancements
- Invasive species management
- Storm damage assessment and recovery



Permits & Regulations General Guidelines

Design projects based on shoreline conditions & desired level of protection, not jurisdictional boundaries

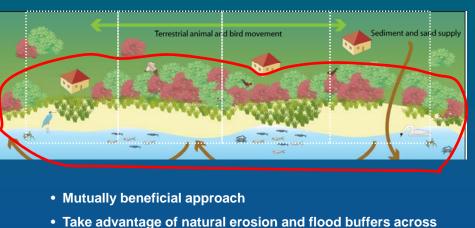
Pre-application review with regulatory agencies encouraged

Concept plans may have to be adjusted as permit review process takes place


Allow at least 2 months, more likely 4-6 months for complicated projects

Check with the local county or city environmental office <u>BEFORE</u> doing <u>ANY</u> shoreline work

Integrated Shoreline Management



- property lines and across habitat types
- Will the permit process allow for it ???



Acronyms

• E & S	Erosion & Sediment control
---------	---------------------------------------

- RPA Resource Protection Area
- CBPA Chesapeake Bay Preservation Act
- WQIA Water Quality Impact Assessment
- JPA Joint Permit Application
- VMRC Virginia Marine Resources Commission
- VIMS Virginia Institute of Marine Science
- USACOE US Army Corps of Engineers

Permitting Agencies - Local Chesapeake Bay Preservation Act

Riparian buffer modifications

Permits and Forms that may be required

- Tree pruning
- Tree removal
- Bank grading
- Upland retaining structures
- Land disturbance
- Erosion and sediment control (E & S)
- Riparian buffer modification
- Water quality impact assessment
- Landscape restoration agreement
- Building permit

Permitting Agencies - Local Chesapeake Bay Preservation Act

CBPA Resources of concern

- Water quality
- Riparian buffers
- Non-tidal wetlands adjacent to shoreline
- Tidal wetlands

Potential Conflicts

- Tree removal for access and bank grading
- Acceptable landscape restoration

Permitting Agencies – Local Tidal Wetlands/ Dunes & Beaches Act

Tidal wetlands or beach modifications

Permits and Forms that may be required

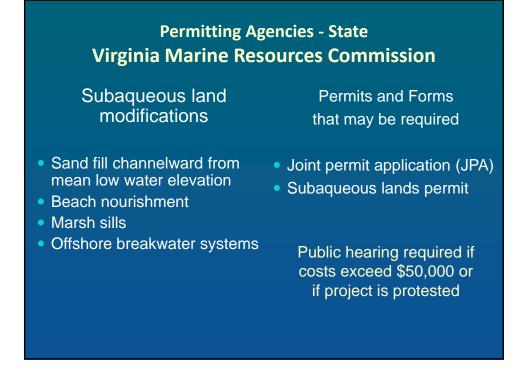
- Sand fill
- Beach nourishment
- Install fiber logs
- Marsh sills
- Breakwaters

• Joint permit application (JPA)

• Local Wetlands Board permit

Public hearing required







Permitting Agencies - Federal U.S. Army Corps of Engineers

Wetland and subaqueous land modifications	Permits and Forms that may be required
See previous lists	 Joint permit application (JPA) Nationwide or regional permit Individual permit

Permitting Agencies - Federal U. S. Army Corps of Engineers		
Resources of Concern	Potential Conflicts	
 Waters of the United States 	 Navigation interests 	
 Threatened and endangered species 	 Exceeding thresholds of regional permit allowance 	
 Tidal and non-tidal wetlands 	 Time of year restrictions for northeastern beach tiger beetle 	

Special Thanks to Bobbie Burton and Katie Register also Longwood University



For sharing this public demonstration project and being a supportive community partner

Contact Information:

Karen Duhring Center for Coastal Resources Management Virginia Institute of Marine Science PO Box 1346 Gloucester Point, VA 23062 (804) 684-7159 karend@vims.edu